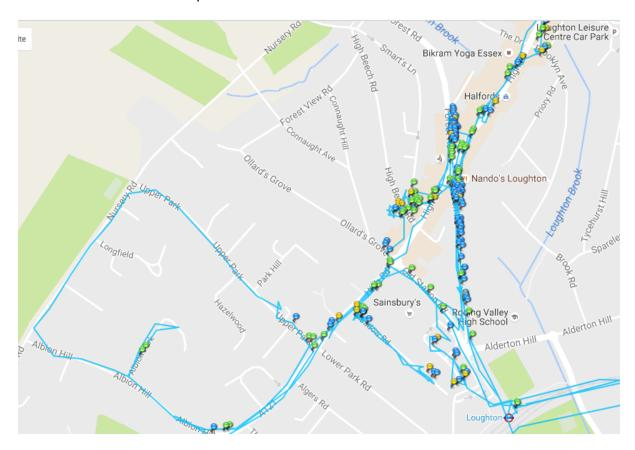
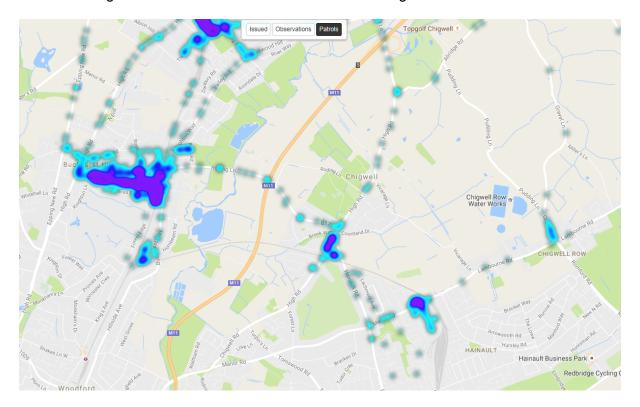
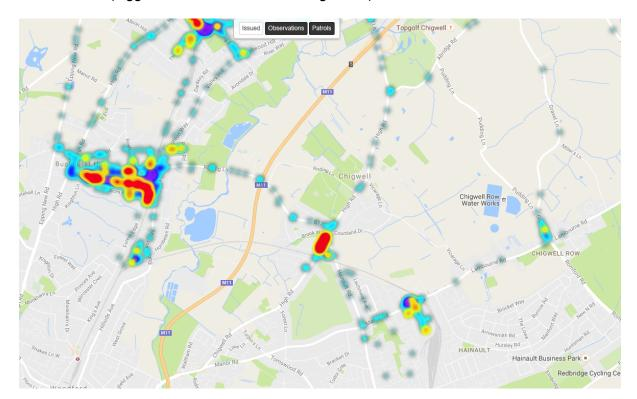
The information as viewed in the offices live so it is possible to see where a CEO was and what location the CEO had patrolled.



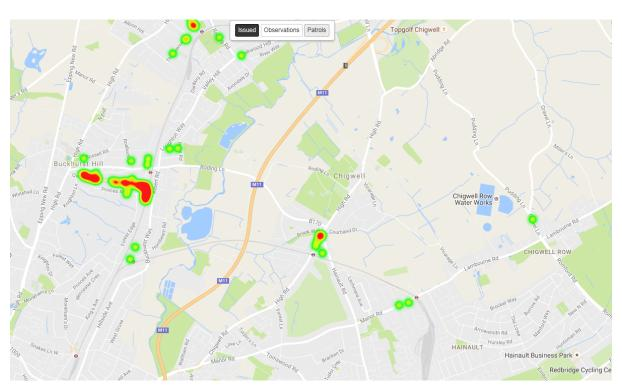
The following are examples of the more general patrol "heat maps": Patrols in Chigwell / Buckhurst Hill in the week commencing 14/11/16.



## Observations (logged vehicles in limited waiting areas) overlaid.



## PCNs that were issued on the same timescale.



The map below shows that the Epping Forest District get the majority of all NEPP enforcement.

